

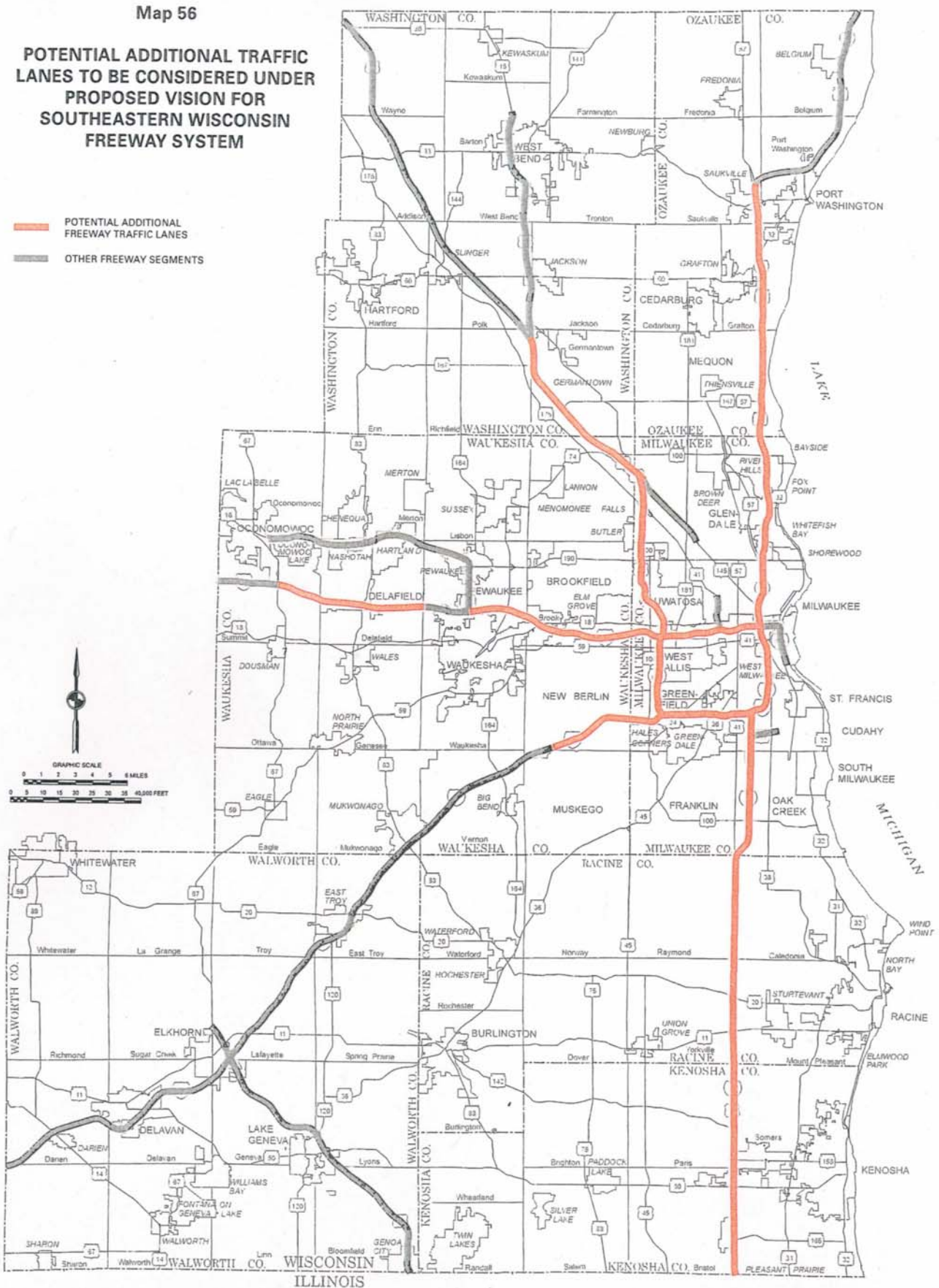


Map 56

POTENTIAL ADDITIONAL TRAFFIC LANES TO BE CONSIDERED UNDER PROPOSED VISION FOR SOUTHEASTERN WISCONSIN FREEWAY SYSTEM

 POTENTIAL ADDITIONAL FREEWAY TRAFFIC LANES
 OTHER FREEWAY SEGMENTS



Source: SEWRPC.