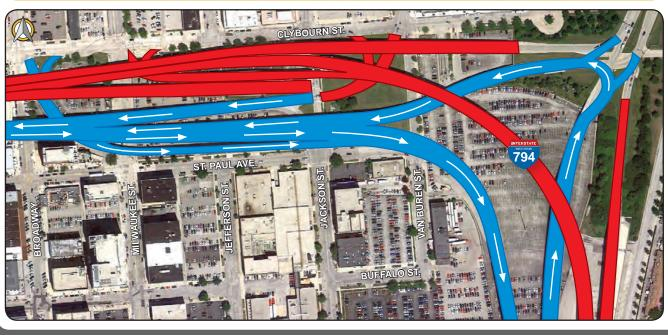
I-794 LAKE FREEWAY/HOAN BRIDGE GET AROUND GUIDE • LATE 2014 THRU LATE 2015



The I-794 Lake Freeway and Daniel Hoan Memorial Bridge connect I-794 in downtown Milwaukee, Wisconsin, to the Lake Freeway, across the Milwaukee River inlet and are key links in southeast Wisconsin's transportation network.



The Wisconsin DOT is making major improvements to the Daniel Hoan Memorial Bridge and the I-794 Lake Freeway. Construction began in Fall 2013 and will continue through late 2015. Traffic will be maintained on the Daniel Hoan Memorial Bridge and I-794 Lake Freeway during peak travel times. This guide will help you navigate the ramp closures, lane restrictions and overnight closures that are planned throughout the duration of the project. **Be in the Know Before you Go! Visit projects.511wi.gov** for up-to-date information.

ROADWAYS/RAMPS OPEN:

- Broadway entrance ramp to I-794 East (SB)
- Jackson Street entrance ramp to I-794 West
- I-794 West (NB) exit ramp to Lincoln Memorial Drive
 Lincoln Memorial Drive entrance ramp to I-794 West

ROADWAYS/RAMPS CLOSED:

I-794 East exit ramp to Jackson/Van Buren Street
Lincoln Memorial Drive entrance ramp to I-794 East (SB)

• I-794 West (EB) exit ramp to Milwaukee Street


WHAT'S NEW ON THE I-794 LAKE FREEWAY/HOAN BRIDGE PROJECT IN 2015?

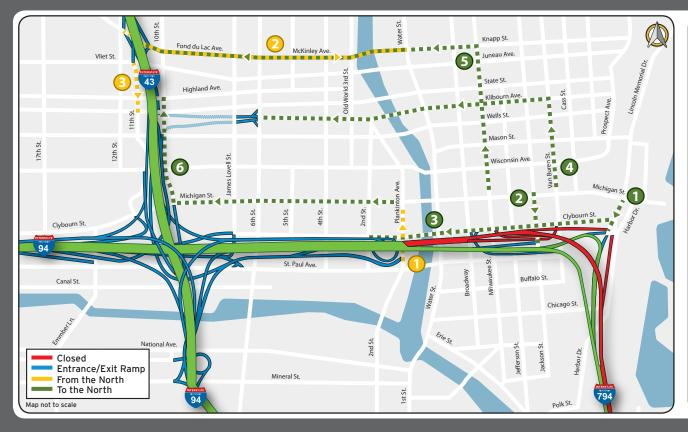
Stage II Changes

The second stage of the I-794 Lake Freeway/Hoan Bridge Project spans from late 2014 to late 2015. With the new I-794 Eastbound lanes, from the Milwaukee River to the Lake Interchange, and the Southbound Hoan Bridge rehabilitation complete, crews will focus on rehabilitation of the northbound Hoan Bridge and westbound I-794, from the Lake Interchange to the Milwaukee River.

What to look for:

- The eastbound exit to Van Buren Street will be closed from late 2014 to late 2015 and the eastbound exit to the Lakefront remains closed. Traffic headed to downtown/Lakefront/Third Ward, from the west on I-94, will use the Marquette Interchange exits west of the Milwaukee River. Traffic headed downtown/Lakefront/Third Ward, from the north and south on I-43, will utilize the Plankinton Avenue exit or Marquette Interchange ramps west of the river. (see maps)
- The Jackson Street entrance ramp to I-794 West will reopen.
- The Broadway entrance ramp to the southbound Hoan Bridge will reopen.
- The I-794 Westbound exit to Milwaukee Street will remain closed for reconstruction.
- The southbound Lincoln Memorial Drive entrance to the Hoan Bridge remains closed until late 2015. Traffic will utilize Michigan Street west to Broadway, south on Broadway to the I-794 East/Southbound Hoan Bridge entrance ramp. (see maps)
- The northbound Hoan Bridge exit to Michigan Street/Lincoln Memorial Drive will remain open.





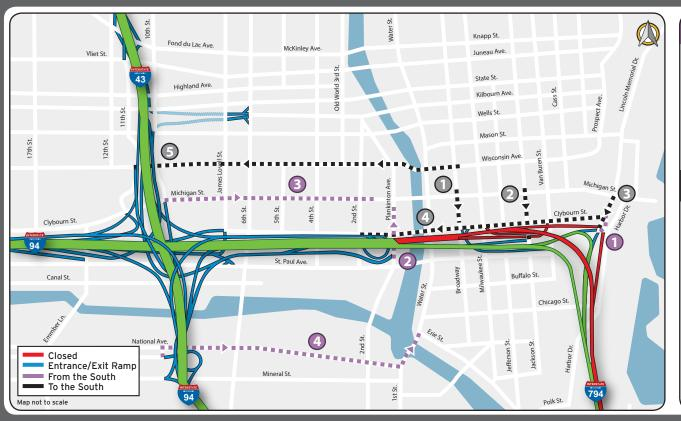
FROM THE NORTH:

- 1. I-43 South to I-794 East (SB) to Plankinton Avenue
- 2. I-43 South to McKinley/Fond du Lac Avenue exit
- **3.** I-43 South to 11th Street exit

TO THE NORTH:

- **1.** Lincoln Memorial Drive entrance to I-794 West to I-43 North
- **2.** Jackson Street entrance ramp to I-794 West to I-43 North
- **3.** Clybourn Street west to 2nd Street entrance ramp to I-43 North
- **4.** Van Buren Street north to Kilbourn Avenue, west on Kilbourn Avenue to I-43 North
- **5.** Milwaukee Street north to Knapp Street, west on Knapp Street to McKinley Avenue, west on McKinley/ Fond du Lac Avenue to I-43 North

6. Michigan Street west to 10th Street, north on 10th Street to Highland Avenue, west on Highland Avenue to I-43 North



FROM THE SOUTH:

I-794 West (NB) to Lincoln Memorial Drive exit
 I-43 North to I-794 East (SB) to Plankinton Avenue exit

3. I-43 North to 10th and Michigan Street exit, east on Michigan Street

4. I-43 North to National Avenue exit, east on National Avenue to 1st Street, north on 1st Street

TO THE SOUTH:

- **1.** Broadway entrance ramp to I-794 East (SB)
- **2.** Jackson Street entrance ramp to I-794 West to I-43 South
- **3.** Lincoln Memorial Drive entrance to I-794 West to I-43 South
- **4.** Clybourn Street west to 2nd Street entrance ramp to I-43 South
- **5.** Wisconsin Avenue west to 11th Street entrance ramp to I-43 South



FROM THE WEST:

1. I-94 East to 13th Street exit to St. Paul Avenue or Michigan Street

2. I-94 East to James Lovell Street/St. Paul Avenue exits

3. I-94 East to I-43 North to Kilbourn Avenue Tunnel exit

4. I-94 East to I-43 North to McKinley/Fond du Lac Avenue exit

TO THE WEST:

1. Lincoln Memorial Drive entrance ramp to I-794 West to I-94 West

2. Jackson Street entrance ramp to I-794 West to I-94 West

3. Clybourn Street west to 6th Street entrance ramp to I-94 West

4. Michigan Street west to 11th Street entrance ramp to I-94 West